

Navy of Peru General Directorate of Captaincies and Coastguards Maritime Authority of Peru



Outline







Introduction



Introduction

<u>Peru</u>

- Located in western South America.
- Sharing borders with Ecuador, Colombia, Brazil, Bolivia, and Chile,
- 3.100 km long coastline borders the Pacific Ocean.
- 33 million population.
- Consumption of large amounts of seafood,
- Fisheries sector in Peru is a significant provider of jobs.
- Seafood industry is important for the economy, and contributes 1.0% to 1.5% of Peru's GDP.







Peruvian Maritime Authority

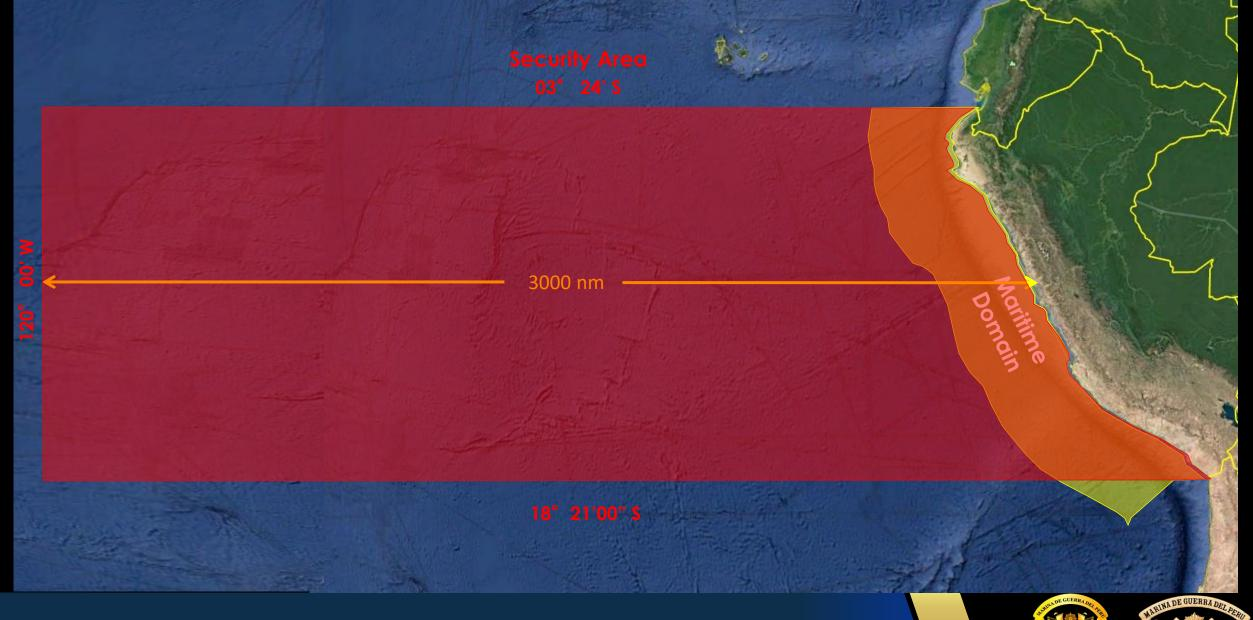


Maritime Authority of Peru

Mission:

Exercise the Maritime Authority and Administration, regulating and ensuring the safety of human life at sea, the protection of marine environment and its natural resources, as well as repressing all illegal **activities** within the scope of its jurisdiction; carrying out the control and surveillance of all activities in the aquatic environment, in compliance with the law and international conventions, contributing to national development.





Security Area



Maritime Authority of Peru

Common Threats



Illicit Trafficking of Weapons and Goods



Illicit drug trafficking



Ship impersonation



Illegal Timber Trafficking



IUU Fishing



Illegal mining





Theft and Armed Robbery



Illegal constructions



COVID-19



Chemical and biological pollution / bioterrorism



Trafficking and Illegal Human Migration / Stowaways




Illegal Transportation and Fuel Smuggling

Maritime Authority of Peru

Assets to fulfill the duties

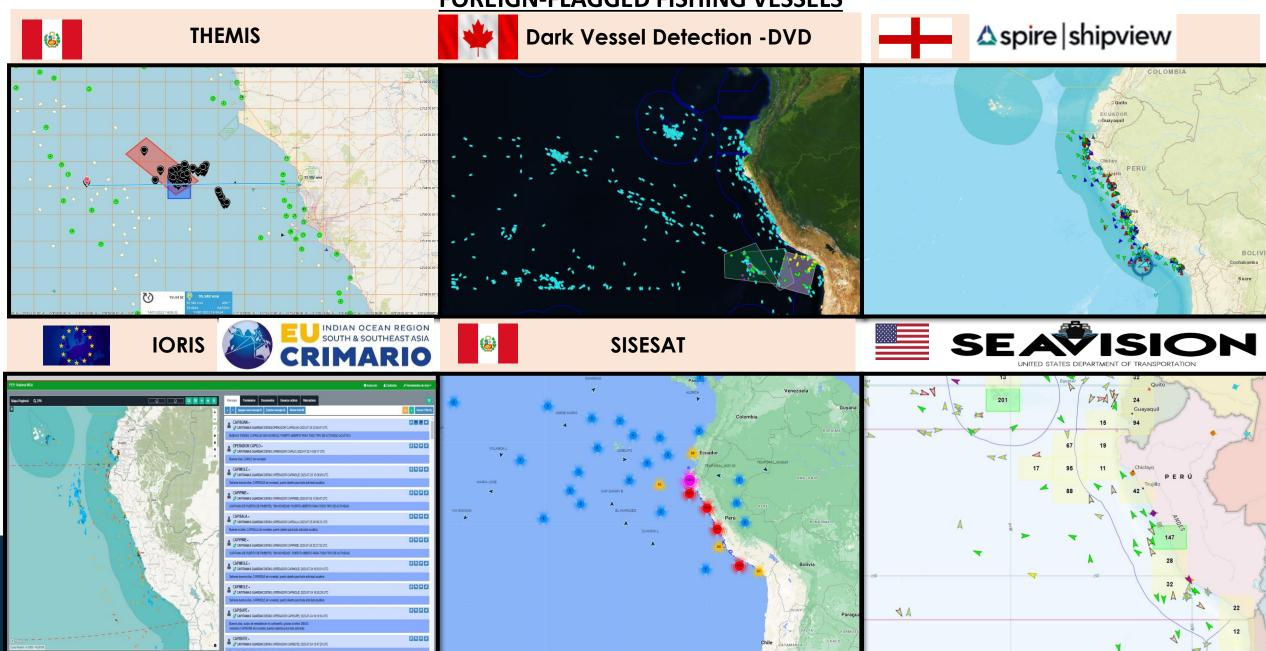
Monitoring and control of marine traffic in the Maritime Domain is carried out with the SIMTRAC

Constant electronic monitoring of all fishing vessels outside the maritime domain is carried out



ELECTRONIC RESOURCES FOR THE MONITORING AND IDENTIFICATION OF

FOREIGN-FLAGGED FISHING VESSELS



Maritime Authority of Peru

Assets to fulfill the duties









Maritime Authority of Peru

Assets to fulfill the duties (Navy's support)





Peru as a Fishing Country





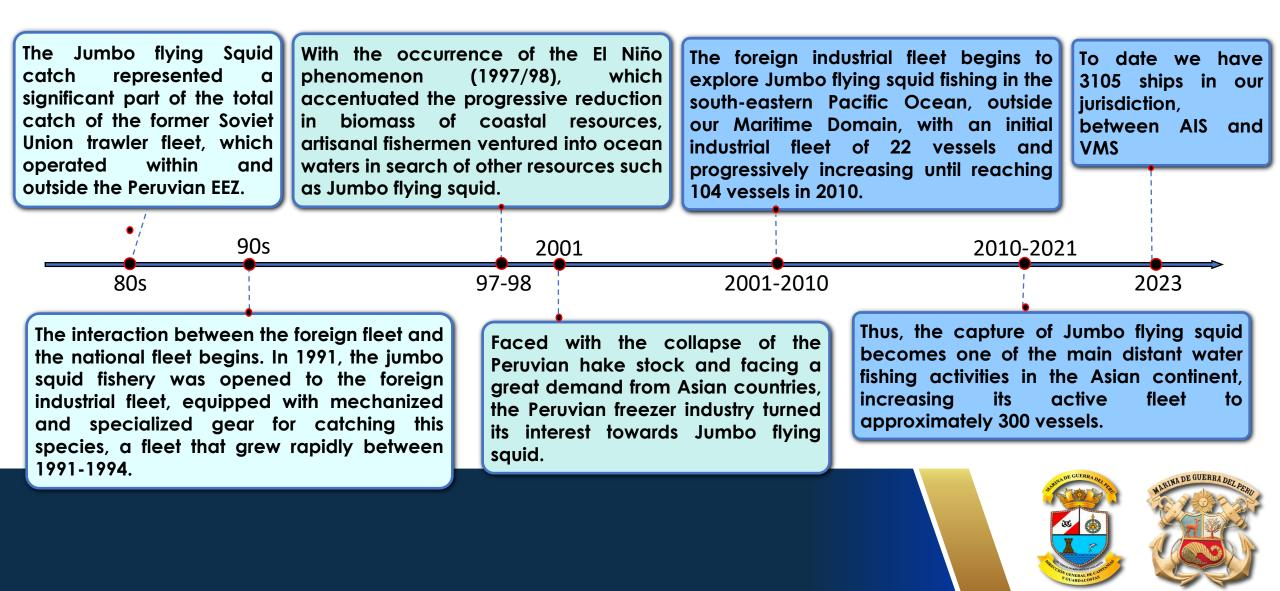
IN THE PERUVIAN SEA SOME **750 SPECIES OF FISH** HAVE BEEN IDENTIFIED, **872 OF MOLLUSCS, 412 OF CRUSTACEANS, 45 OF ECHINODERMS AND 240 OF ALGAE**, AS WELL AS CHELONIANS, CETACEANS AND MAMMALS, OF WHICH ONLY A SMALL FRACTION ARE COMMERCIALLY EXPLOITED.





Peru as a Fishing Country

Timeline of capture "Jumbo flying Squid" by foreign fleet



Peru as a Fishing Country

COMPARISON OF CATCH FOR JUMBO FLYING SQUID BETWEEN PERU AND CHINA (IN TONS.)

	China	Peru	Year
	70 000	427 000	2009
	264 000	451 061	2013
	346 200	323 337	2016
	296 000	295 975	2017
	306 000	526 902	2019
	358 000	492 363	2020
N. W. W.	421 971	500 000	2022
N. W. W.		420 000	2023





TYPE OF SQUID VESSELS

CHINA: 527













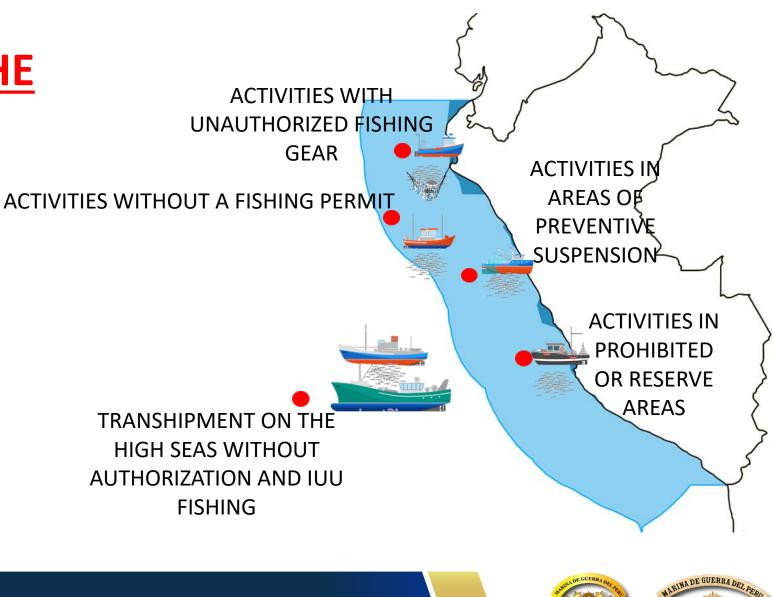
50% AROUND THE WORLD FISHING IS NOT REPORTED PERU IS LOSSING 300 -400 MILLION DOLLARS PER YEAR DUE TO ILLEGAL AND INDISCRIMINATE FISHING

26 MILLION TONS OF MARINE RESOURCES ARE FISHED ILLEGALLY EVERY THE YEAR



ILLEGAL FISHING ACTIVITIES FOUND IN THE PERUVIAN SEA





Mobility and effort of the foreign fishing fleet

Foreign fishing fleets at a global level move on the high seas following the Jumbo flying squid resource.

The entry of the resources into the EEZ favours the development of illegal activities, with possible effects on the ecosystem.

If these activities are permanent, the non-straddling resources are affected.

Affectation to fisheries of the coastal States must be studied and observed







Mobility and effort of the foreign fishing fleet

Jumbo flying squid: Main fishing resource in terms of labour generation, surpassing anchoveta (automated processes)

Peru exported Jumbo flying squid for a value of 847 million dollars. 16% of the Jumbo flying squid is captured in Peruvian waters.

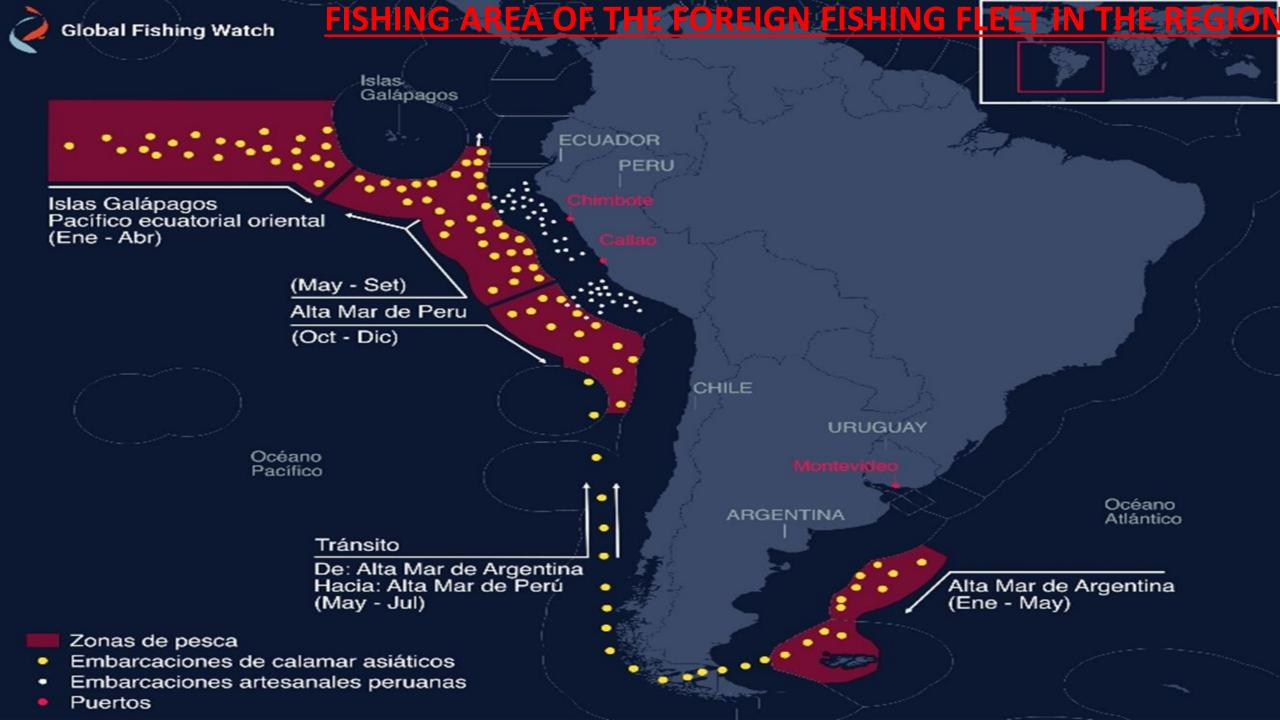




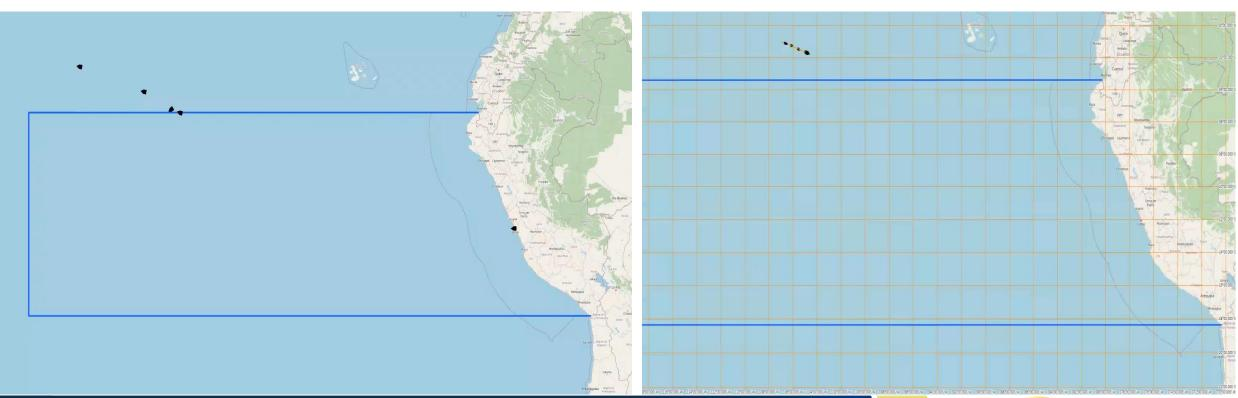


Socioeconomic factor of Jumbo flying Squid resource

NATIONAL	INTERNATIONAL
 Resource represents the 2nd fishery product for national export (\$847 million USD). 	Resource demanded by the Asian market and captured worldwide.
 Exploitation occurs in areas inside and outside the 200 nautical miles, seasonally. 	• Exploitation occurs in international waters without the regulatory framework of the States.
 Fishing fleet is made up of artisanal vessels from the Peruvian north coast, constituting the national fishing effort in extracting the resource. 	 Fishing fleets consist of medium-sized and larger vessels with additional for logistics supply and factories.
 Moderately long operations are carried out, but based on land. 	Sustained actions are performed without return to land.
• Do not reach the formality of their activities. They are subject to national regulations. Payment of taxes in favor of the national treasury.	• Operate under the regulations of the high seas and do not pay taxes.
 Landing and processing of resource mainly in the northern zone of Peru. 	Resource is derived to international markets.
 Important source of labour generation in capture and processing. 	 For Peru, it does not generate direct or indirect local labour.



- Fleet of approximately 320 vessels, mostly Asian flagged.
- Despite the technological tools for monitoring, there could be bad practices that make it difficult to identify and locate them.



Source: SIMTRAC (2023)



MOVEMENT OF THE FOREIGN FLEET

FISHING VESSELS

REEFERSTANKERS

STORAGE IN REFRIGERATED CONTAINERS, SO THAT THE FISHING BOATS FOCUS ON FISHING ACTIVITIES. TO REFUEL AT SEA, TH FISHING FLEET USES TAN THAT ARE SUPPLIED WIT FROM A REFINERY II PANAMA

Fishing P

JUMBO FLYING SQUID FISHING VESSEL





AWAY FROM THEIR PORTS AND FOR LONG PERIODS



FACTORY SHIP



MOTHER SHIP



OIL TANKER SHIP




Patrolling with Coast Guard Ships






IUU Fishing Patrolling



Patrolling









International Cooperation possibilities



International Cooperation Possibilities



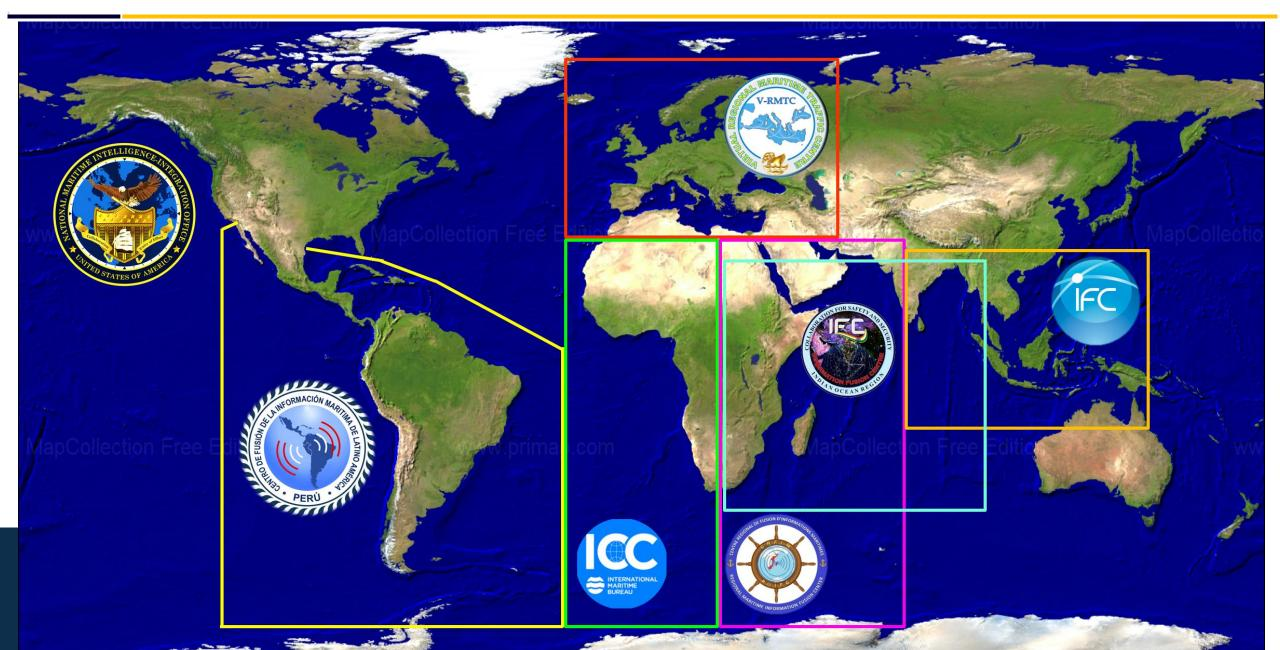
Maritime Information Fusion Centre for Latin America (IFC-Peru)

RD N°504-2019 (1st of August, 2019)

The IFC-Peru was created in the facilities of the Coast Guard Operations Command. For the collection of open source data, in the **Area of Interest**, in order to provide **timely and accurate information** for the national and international maritime community.



International Cooperation Possibilities



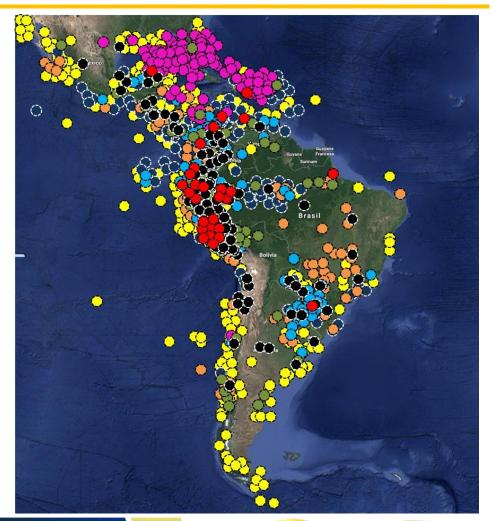
International Cooperation Possibilities

Informing the current trends on illegal acts and relevant maritime incidents in the region, with the fundamental aim of providing greater safety and security to the maritime community.

Armed robbery (AR)
Piracy (IP)
Maritime Terrorism (TM)
Maritime Incidents (IM)
Illegal, unreported and unregulated (IUU) fishing
Smuggling and illicit drug trafficking (C&TID)
Irregular Migration and Human Trafficking (MITP)
Environmental Safety (SEGA)
Cyber Security (SEGC)

Other topics of interest

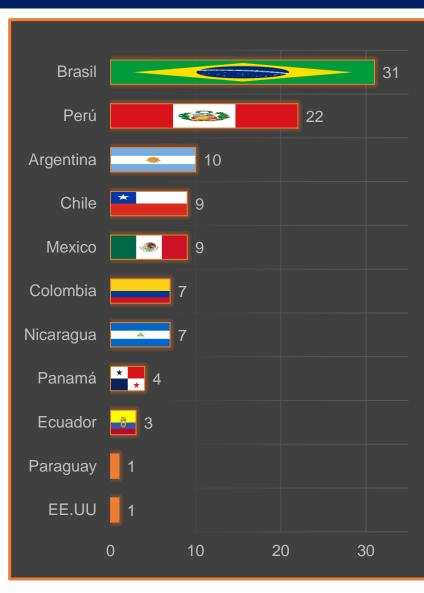
Source: IFC Peru. 2023. Maritime Information Fusion Centre for Latin America. IFC Peru Weekly Report







ILLEGAL, UNREPORTED AND UNREGULATED (IUU) FISHING DATA – GEOLOCATION





CONTROL ACTIONS IN PERU REPRESENT 21% OF ALL CASES IN THE REGION.

REPORTS INDICATE THAT FROM JANUARY TO JUNE 108 PEOPLE AND 340 BOATS HAVE BEEN ARRESTED FOR CARRYING OUT ACTIVITIES RELATED TO THIS CATEGORY.

<N30

PERL

CASE:OPERATION CARRIED OUT TO INTERVENE ILLEGAL FISHING IN JURISDICTIONAL WATERS



MEANS EMPLOYED

MISSILE FRIGATES





HELICOPTER

SUBMARINES






COASTGUARD



PHOTOGRAPHIC TAKES MADE FROM SUBMARINE











COAST GUARD OPERATIONS PERSONNEL ENTERING THE VESSEL

CAPTURED FISHING VESSELS







FISHING PEOPLE LIVE AND WORK IN VERY BAD CONDITIONS



21



"Safe and Secure seas, effort of all"

Thank you!

